

## ALL MEMBER ANNUAL MEETING

DIXON/SOLANO RCD WATER QUALITY COALITION

HYBRID MEETING – NOVEMBER 2, 2023

6 PM - 7:15 PM

PLEASE NOTE: THIS MEETING IS BEING RECORDED TO POST ON OUR WEBSITE FOR FUTURE VIEWING.

### GROUND RULES FOR ZOOM PARTICIPANTS

- All Zoom participants will be muted for the presentation, you can unmute for the Question and Answer (Q & A) portion at the end of the event.
- Use the Chat Room for the following:
  - To receive the 0.5-hour INMP CEU for the meeting, you must type and send your full name and email address and keep your camera on.
  - For Q & A at the end of the presentation as an alternative to unmuting, you can type in your question.

### AGENDA

- PROGRAM & COALITION UPDATE Martha McKeen, Dixon RCD
- NITROGEN CREDITS: SOIL, WATER & ORGANIC AMENDMENTS Annie Burkholder, Dellavalle Lab
- ORGANIC SOIL AMENDMENTS: BIOSOLIDS Amy King, Solano RCD
- Q & A Question and Answers

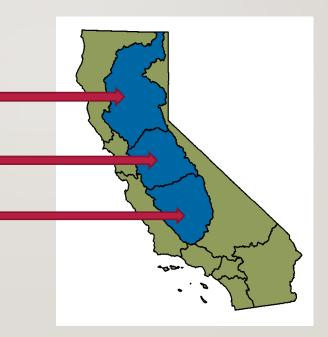


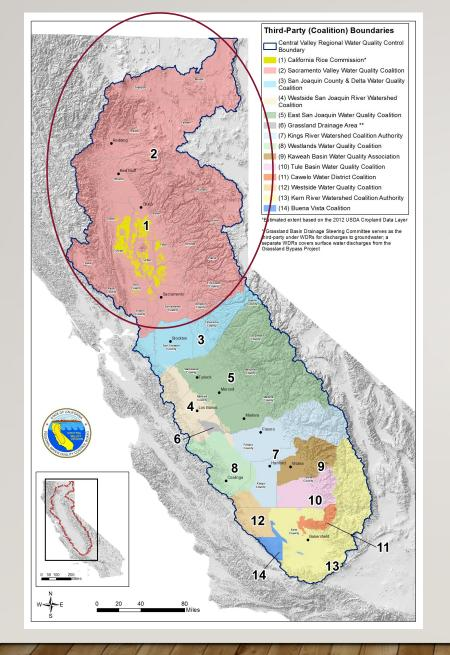
## COALITION UPDATE

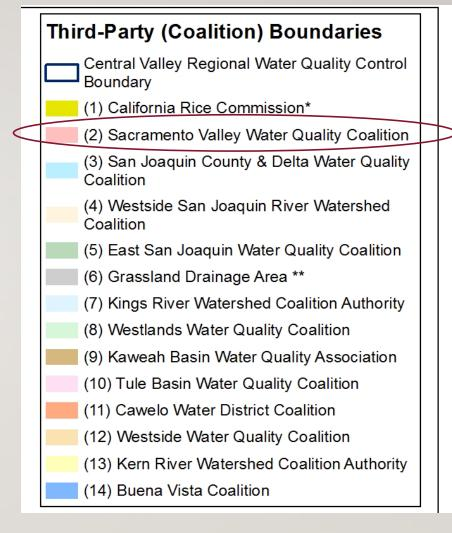
Martha McKeen, Program Coordinator – Dixon RCD

# CENTRAL VALLEY REGIONAL WATER QUALITY CONTROL BOARD – REGION 5

- "Regional Board"
- Divided into three major watersheds:
  - Sacramento River Basin
  - San Joaquin River Basin
  - Tulare Lake River Basin







Sacramento River Basin is the largest watershed in CA with approx. 27,000 sq. miles and 30% of the state's total surface water!

# SACRAMENTO VALLEY WATER QUALITY COALITION (SVWQC)

- SVWQC was formed by the Northern CA Water Association (NCWA)
- SVWQC holds the group permit with the Regional Board
  - Bruce Houdesheldt, Water Quality Director
  - Chelsie Bryden, Program Coordinator
- Dixon/Solano RCD Water Quality Coalition (DSRCDWQC) is one of 11 subwatersheds

#### Sacramento River Watershed



#### 11 13 Subwatersheds

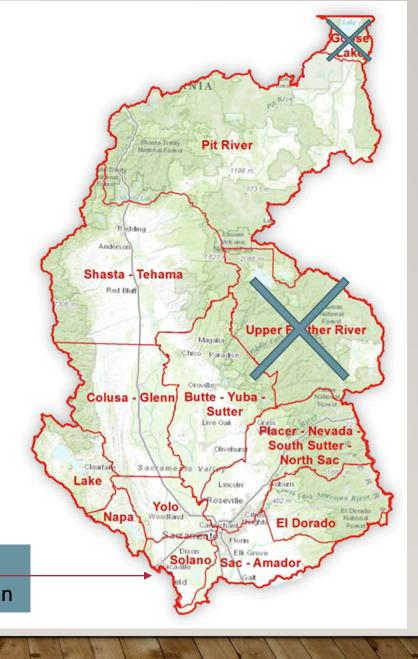
#### <u>Upper Subwatersheds - 6</u>

- Goose Lake
- Pit River
- Shasta-Tehama
- Upper Feather River
- PNSSNS
- El Dorado
- Lake
- Napa

#### Valley Floor Subwatersheds - 5

- Colusa-Glenn
- Butte-Yuba-Sutter
- Yolo
- Solano
- Sac-Amador

Dixon/Solano RCD
Water Quality Coalition



# WHAT DOES THE SAC-VALLEY WATER QUALITY COALITION DO FOR US?

- Ensure the Regional Board stays current on outreach and compliance efforts for unenrolled, non-reporters, and non-responsive landowners.
- Continued efforts to exempt irrigated pastures and those landowners that do not apply nitrogen
  - Goose Lake was made exempt in 2021
  - Upper Feather River was made exempt in 2022
  - Efforts are being made to make Pit River subwatershed exempt and other Upper subwatersheds
- How about Dixon/Solano Pasture No nitrogen applied exemption?
  - The Valley floor subwatersheds have a different landscape than the Upper subwatersheds therefore will have some risk to groundwater so an exemption is probably not going to happen here.
  - Two positive reduced reporting for Pasture No N:
    - Do not have to complete the INMP SR
    - Do not have to do the GW MPIR (this year)

# WHAT DOES THE SAC-VALLEY WATER QUALITY COALITION DO FOR US?

- Subwatershed tours with Regional Board staff where we show highlights of diversity in farming practices and the dedication of Sac-Valley farmers and ranchers in protecting water quality.
- 2023 Tours:
  - Colusa-Glenn and Butte-Yuba-Sutter in August
  - Pitt River in October
- Attend Regional Board meetings on our behalf, keep up on requirements, and reporting dates, coordinate meetings, trainings, and water monitoring, and synchronize all of this with the correct consultant and/or third party responsible for completing the tasks for us per the WDR-Waste Discharge Requirements or the "Order".

## MEMBERSHIP & PROGRAM UPDATE

## MEMBERSHIP TOTALS

- 634 Members enrolled
- 1,457 Parcels enrolled
- 122,227 Acres enrolled

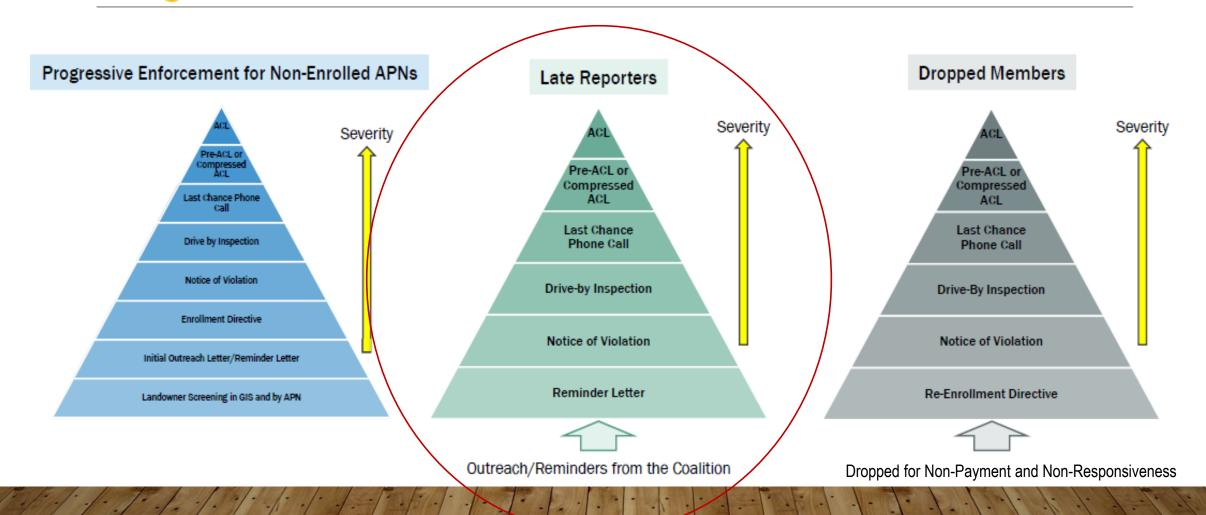


## FARM REPORTING CROPYEAR 2022

- Final results: 99% of growers completed their Farm Reporting
- That means one member did not complete the farm reporting.

• The Regional Board has sent this member a certified letter - Notice of Violation for failure to comply with program requirements.

## Regional Board Enforcement Efforts



### FARM REPORTING CROPYEAR 2023

A detailed farm reporting letter will be emailed on or around December 1st

## Farm reporting is due: February 15, 2024

- Late fees apply after 02/15/2024 Late Reporting Fees are 20% of membership fees or \$100 whichever is more.
- If farm reporting is not received or is incomplete by July 1<sup>st</sup>, the member is placed on an enforcement list that the Coalition is required to give to the Regional Board.

## FARM REPORTING CHECKLIST CROPYEAR 2023

ALL MEMBERS ARE REQUIRED TO REPORT THE FOLLOWING IN THE DMT:

- ☐ Verify My **INFO** (contact information)
- ☐ Verify **ACCOUNT**, Reporter name, account completion & account balance
- ☐ Verify **ACCOUNT CONTACT**, billing contact
- ☐ Verify PARCELS
- ☐ Verify **CROPPING**, irrigated acres, GW% used & crop year for permanent crops
- ☐ Complete INMP SR, management units, reporting & certification
- □ Complete **OUTREACH/TRAINING** enter the education event "attended"
- Complete the **MPIR** irrigation wells, irrigation uniformity, and crop fertility plan
- ☐ Verify SECP Plan acknowledge understanding of requirements
- □ Complete INMP WORKSHEET Download a copy for crop year 2024 and keep onsite on-farm



## FARM REPORTING CHECKLIST CROPYEAR 2023

ALL MEMBERS ARE REQUIRED TO REPORT THE FOLLOWING IN THE DMT:

□ Verify **CROPPING**, irrigated (farmed) acres & crop year for permanent crops

All crops must have acreage including:

Winter wheat, triticale, and other hays and grasses that may or may not be irrigated or are passively irrigated.

Exceptions are:

- ☐ Fallow-No Water (Due to drought or allocation)
- ☐ Fallow-No Operator (Not farming the land unable to find tenant or tenant left with short notice, etc.)
- ☐ Fallow-In Transaction (Orchard replacement, vineyard replacement, rotation of crop)

### FARM REPORTING CROPYEAR 2023

- DMT Data Management Tool
  - Do you still have your login? If not, contact us ASAP.
  - If you are a new member that did not report in crop year 2022, your login will be sent to you this reporting year.

CLICK HERE

Member Online Data Management Tool

• If you are an owner who has a reporter (tenant) complete your farm reporting, then they have a separate login.


VISIT: dixonrcd.org/irrigated-lands

Click on the green button to take you to the login portal.

• Remember you can always make an appointment for an office visit with Martha to complete your farm reporting.

## STAFF AT DIXON RCD

- Kelly Huff, District Manager
- Martha McKeen, Program Coordinator
- Joanna Yac, Office Manager



• We continue to partner with the staff of Solano RCD throughout the year and during the farm reporting season for technical assistance.

### **BOARD MEMBERS**

#### **DIXON RCD**

- David Viguie
- Sam Beukelman
- Spencer Bei
- Eric Schene
- Daniel Jones
- Jim Campbell, Associate
- Leo Soukeris, Associate

#### **SOLANO RCD**

- Kurt Balasek
- Paul Lum
- Randi Thompson
- Kathie Stutz
- Chris Calvert
- Glenda Riddle
- Vacant

#### **ADVISORY Ad Hoc COMMITTEE**

- Kurt Balasek
- Spencer Bei
- Bruce Brazelton
- Paul Lum
- Cork McIsaac Rep. for Sac Valley
- David Viguie
- Vacant
- Vacant

## **FINANCES**

## **INVOICING FISCAL YEAR 2024**



- Invoices were sent on October 2<sup>nd</sup> and due on December 2nd
- Member Fees are \$3.75 per irrigated acre... NO CHANGE from last year.
- Credit for Pasture with no nitrogen applied for the previous year applied to the invoice.
- Currently, we are at 40% PAID.



- We now take online CC and debit payments!
  - There is a 2.25% service fee to the user, not the Coalition.

## FISCAL YEAR 2023 BUDGET RECAP

- FY 2023 actual ending fund balance on June 30, 2023, was \$205,121
- Anticipated \$146,146
- Why such a large difference?
  - A positive net position of \$12,928
  - Used less staff time
  - Large spike in interest income
  - \$16,417 carryover from SVWQC the previous year

Dixon/Solano RCD Water Quality Coalition July 2022 - June 2023 Finances	
Total Income	\$ 456,005.65
Membership Fees (\$3.75/acre)	\$ 448,774.18
Interest	\$ 7,231.47
Total Expenses	\$ 443,077.95
State Board Fees (\$1.35 per irr/acre) RCD Staff RCD Direct Cost	\$ 156,514.56 \$ 119,609.88 \$ 4,681.64
Surface Water Monitoring	\$ 48,902.71
Groundwater Monitoring	\$ 61,008.55
Reporting Requirements	\$ 26,835.01
SVWQC Fees	\$ 25,525.60
Fund Balance - 06/2023 (Final)	\$ 205,121.00

## FISCAL YEAR 2024 BUDGET PLANNING

#### Dixon/Solano RCD Water Quality Coalition July 2023 - June 2024 Finances

Budgeted Income	\$ 452,164.62
Membership Fees (\$3.75/acre)	\$ 450,664.62
Interest	\$ 1,500.00
Budgeted Expenses	\$ 507,592.49
State Board Fees (\$1.47 per irr/acre)	\$ 173,840.80
RCD Staff	\$ 137,994.00
RCD Direct Cost	\$ 15,030.00
Surface Water Monitoring	\$ 54,661.06
Groundwater Monitoring	\$ 60,685.83
Reporting Requirements	\$ 32,330.17
SVWQC Fees	\$ 33,050.63
Fund Balance - 06/2024 (Projected)	\$ 149,693.13
RCD Direct Cost Surface Water Monitoring Groundwater Monitoring Reporting Requirements SVWQC Fees	\$ 137,994.00 \$ 15,030.00 \$ 54,661.00 \$ 60,685.83 \$ 32,330.13 \$ 33,050.63

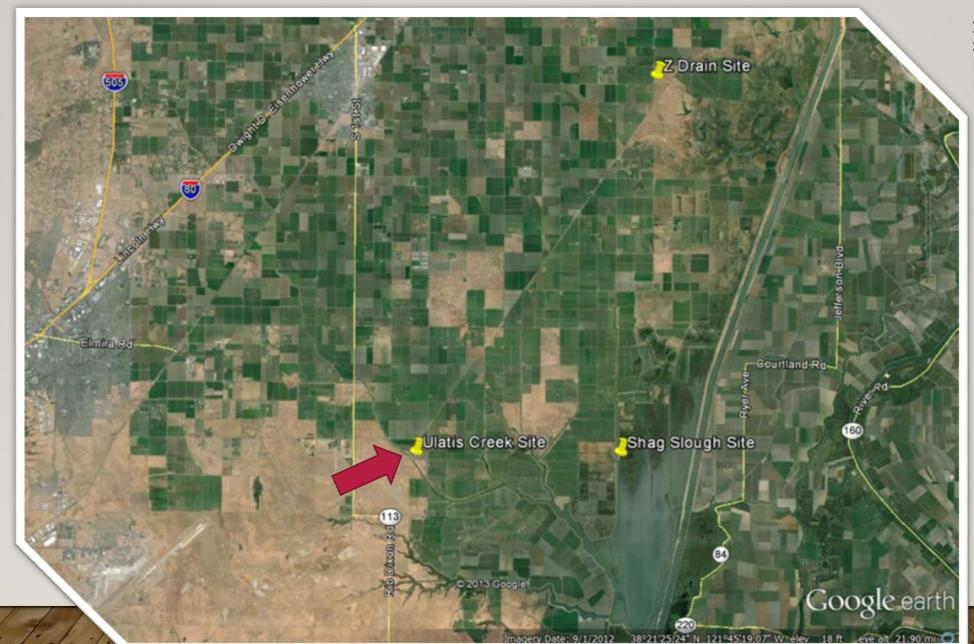
Note: Our budget is approved in June

2024 is a non-assessment water quality monitoring year

- Budgeted income \$452,165
- Budgeted expenses \$507,592
- Net position of -\$55,428
- Projected ending balance for June 30, 2024, is \$149,693
  - No change \$3.75 irrigated/acre fee this year
- Update SVWQC budget in November State fees are \$1.42

For details about the water quality budget contact Martha at 707-678-1655 x 103

## SURFACE WATER



**UCBRD** 

toxicity)

**Representative**Monitoring Site

(Management Plan for sediment

ZDDIX
Special Project
Monitoring Site
Not in use a this time

SSLIB Integrative Monitoring Site

## SEDIMENT TOXICITY MANAGEMENT PLAN

Ulatis Creek at Brown Road Monitoring Site

Date of last exceedance: April 21, 2022

- Extends <u>Sediment Toxicity Management Plan</u> for 3 years, until 2025.
- No exceedance in 2023

Keep up the good work and follow BMP-best management practices while using pyrethroids or any pesticide.

Visit our website at: dixonrcd.org/bmps-for-pesticides



### **SURFACE WATER MPIR\***

- \*Management Plan Implementation Report It is not the MPIR in the DMT data management tool-online reporting
- It is required and triggered by our management plan for sediment toxicity
- The SW MPIR is specific to only tomato, alfalfa, barley and pear growers that use lambdacyhalothrin and bifenthrin
- It is a 13-question survey about irrigation and sediment run-off practices
- Required for specific growers for fall of 2023 and 2024 and ends when the management plan is complete.

## WATER QUALITY MONITORING-WATER COLUMN

• On June 23, 2021, there was a water column toxicity exceedance at the Ulatis Creek monitoring site, where we have an active management plan for sediment toxicity.

Update since then...

As of October 2023, we have not had another water column exceedance at the site.

• This could not have happened without the ongoing efforts of our growers/applicators to use BMP of pyrethroid pesticides.

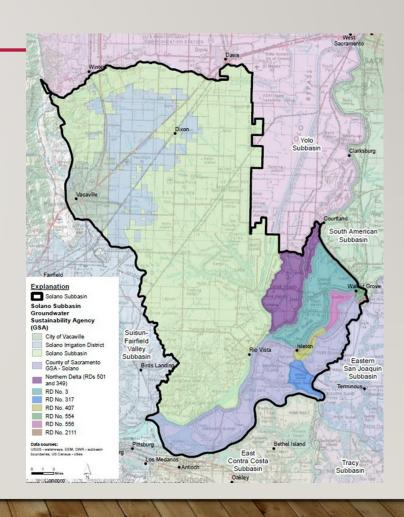
## GROUNDWATER

## GSP-GROUNDWATER SUSTAINABILITY PLAN

- The plan was submitted to the State in January 2022.
- Waiting to hear the evaluation determination:
  - Approved-DWR recommends some changes
  - Incomplete-DWR requires corrective actions-GSA has 180 days to complete to address deficiencies
  - Inadequate-More than 180 days to fix, the State will step in to manage the basin.
- The State has two years to complete the evaluation.

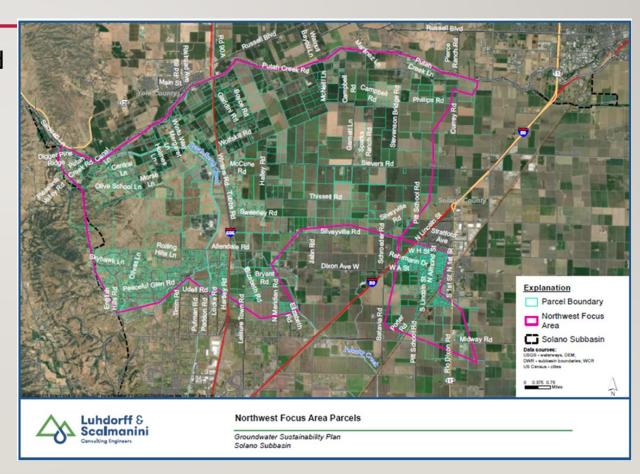
More about this process can be found on the SGMA website

https://water.ca.gov/Programs/Groundwater-Management/SGMA-Groundwater-Management/Groundwater-Sustainability-Plans



## GSP-GROUNDWATER SUSTAINABILITY PLAN

- Overall, the subbasin is considered balanced and is sustainable for the next 50 years with the exception of the Northwest Focus Area
- \$4.4 million grant awarded to the GSA for groundwater protection projects and ongoing costs
- If you have a parcel in this area and are interested in participating in groundwater projects, call Martha with your contact information, project idea, and date available to start a project.



# GSP AND THE DIXON/SOLANO RCD WATER QUALITY COALITION

- Keep coalition members informed with the latest info
- Try to avoid duplicate efforts with data sharing to reduce costs to landowners/operators
- DMT-data management tool data collection to ground truth and improve GSP data on water use

## GSP – STAKEHOLDER ENGAGEMENT

GSA Board Meetings

www.solanogsp.com

www.groundwaterguide.com



## DRINKING WATER WELLS MONITORING

- Parcels enrolled in the Coalition with active drinking water wells must have the water tested for nitrates by December 31, 2023
- For more information, visit:

https://www.waterboards.ca.gov/centralvalley/water\_issues/irrigated\_lands/drinking
water/

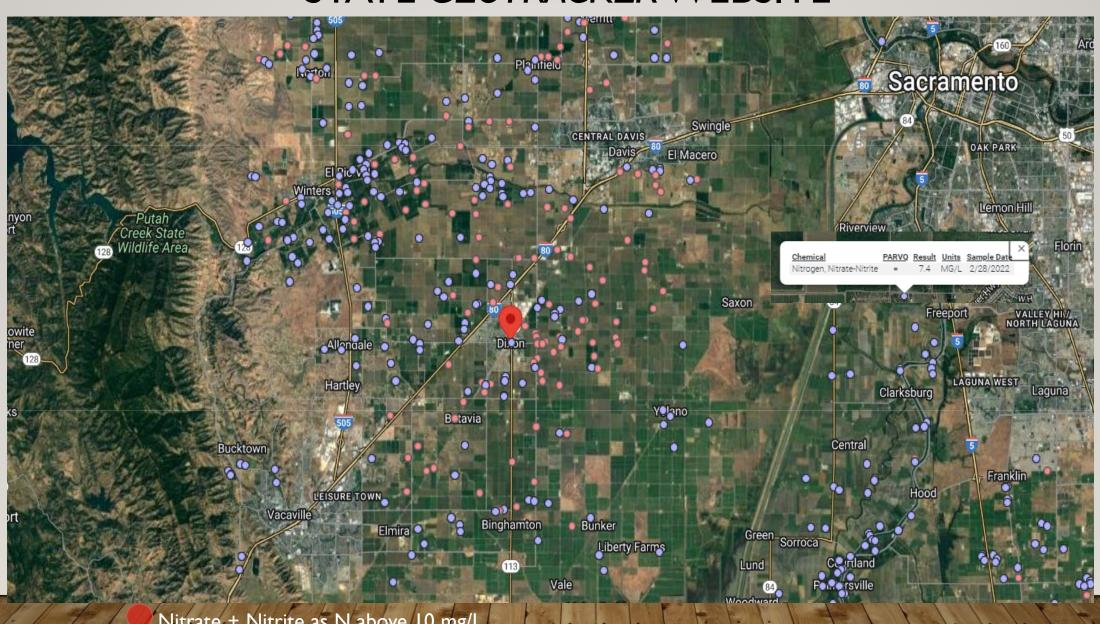
Or

https://www.dixonrcd.org/drinking-water-well-monitoring





## STATE GEOTRACKER WEBSITE

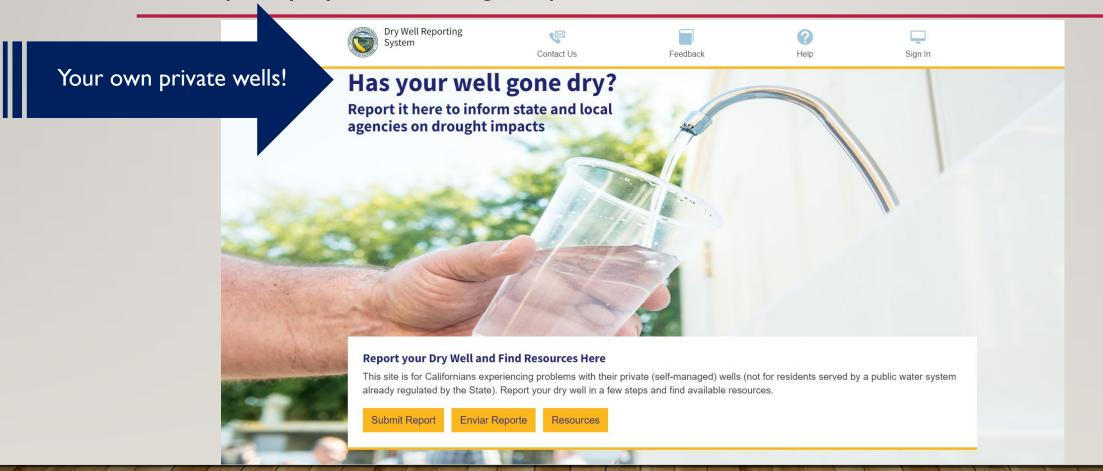


Nitrate + Nitrite as N above 10 mg/L Nitrate + Nitrite as N below 10 mg/L

https://geotracker.waterboards.ca.gov/

### TO REPORT A DRY WELL

https://mydrywell.water.ca.gov/report/



#### **GROUNDWATER WORKSHOP\***



WHEN: Tuesday, January 23, 2024

TIME: 9:00 AM - 12:00 Noon

WHERE: Legion Hall Dixon, CA

The second annual groundwater meeting with local groundwater experts to present interesting information on the topic. Log it in your calendar!

\*We will apply for CDFA INMP CEUs

# INMP SR — IRRIGATION AND NITROGEN MANAGEMENT PLAN SUMMARY REPORT

- Fill out pre-harvest by March 1st what is expected for the season
- Complete after harvest actual totals
- Stays on-farm, data used to complete the INMP SR
- Certify the worksheet if the parcel is in an HVA high vulnerability area for nitrogen
- Be accurate in your reporting. Why?
  - Pasture-No N applied exempt

IRRIGATION AND NITROG		INMP Field or MU:	Crop:	•		
		nem ) lote of me.		10101	PIOTO 0.	
9	4 India	ation Method*	IRRIGATION MANAGEMENT	n Planning		
		ary; if applicable, check		n Planning		
one for Secondary)  Primary Secondary			2. Crop Evapetranspiration			
			(ET, inches)			
		Drip				
	Micro Sprinkler     Furrow     Sprinkler		Anticipated Crop Irrigation     (inches)			
0			(increase)			
		Border Strip	4. Irrigation Water N Concentration			
	0	Flood	(ppm or mg/L, as NO:-N)			
		5. Irrigation	Efficiency Practices* (Check all that	apply)		
Use of ET Water app	in sch	eduling irrigations a schedule to need probe (e.g. tensiometer Harvest / Yield	ARVEST / YIELD INFORMATION		Actual (B)	
Use of ET Water app Use of mo	in sch olication oisture	n schedule to need probe (e.g. tensiometer H Harvest / Yield	☐ Pressure Bomb ☐ Other ☐ Other ☐ Other ARVEST / YIELD INFORMATION		Actual (B)	
Use of ET Water app	in sch olication oisture	n schedule to need probe (e.g. tensiometer H Harvest / Yield	Pressure Bomb Other Other ARVEST YIEAD INFORMATION Information  7. Harvested Yield*		Actual (B)	
Use of ET Water app Use of mo  Production (lbs, ton)	in sch olication oisture on Unit os, etc.)	n schedule to need probe (e.g. tensiometer H Harvest / Yield	Pressure Bomb Other Other ARVEST / YIELD INFORMATION		Actual (B)  Actual N (B)	
Use of ET Water app Use of mo i. Productic (lbs, ton 8. Nitros	in sch olication oisture on Unit on, etc.) gen Ef Check	n schedule to need probe (e.g. tensiometer  Harvest / Yield  Interpretation of the control of th	Pressure Bomb Other Other ARVEST YIELD INFORMATION Information T. Harvested Yield* NITROGEN MANAGEMENT	Expected (A)  Recommended/	Actual N	
Use of ET Water app Use of mo  i. Production (ibs., ton  8. Nitrog ((	in schoolication bisture on Unitions, etc.) gen Ef Check:	n schedule to need probe (e.g. tensionneter H Harvest / Yield I IIIIIIIIIIIIIIIIIIIIIIIIIIIIIIIIII	Pressure Bomb Other Other Other ARVEST / YIELD INFORMATION Information 7. Harvested Yield* NITROGEN MANAGEMENT Nitrogen Sources 9. Soil – Available N in Root Zone	Expected (A)  Recommended/	Actual N	
Use of ET Water app Use of mo  i. Productic (ibs, ton  8. Nitro (ic) Split Ferti Irrigation Soil Testi	in schoolication oisture on Unit on Unit on Unit on Unit on Check:	n schedule to need probe (e.g. tensioneter Harvest / Yield Har	Pressure Bomb Other Other Other ARVEST / YIELD INFORMATION Information  7. Harvested Yield* NITROGEN MANAGEMENT Nitrogen Sources 9. Soil – Available N in Root Zone (Annualized, Ibs/ac) 10. N in Irrigation Water* (Annualized, Ibs/ac)  11. Organic Amendments*	Expected (A)  Recommended/	Actual N	
Use of ET Water app Use of mo  i. Productic (bs, ton  8. Nitro (()  Split Ferti Irrigation Soil Testi Tissue/Pe	in scholication pisture on Unit ss, etc.) gen Ef Check: illizer A Water ing etiole T	n schedule to need probe (e.g. tensioneter Harvest / Yield Har	Pressure Bomb Other Other Other ARVEST / YIELD INFORMATION Information T. Harvested Yield* NITROGEN MANAGEMENT Nitrogen Sources 9. Soil – Available N in Root Zone (Annasiteed, Italian) (Annasiteed, Italian) (Annasiteed, Italian)	Expected (A)  Recommended/	Actual N	
Use of ET Water app Use of mo  Productic (ibs, ton  Nitro (C) Split Ferti Tissue/PC Fertigatio Foliar N A	on Units on	n schedule to need probe (e.g. tensionneter Harvest / Yield	Pressure Bomb Other Other Other ARVEST / YIELD INFORMATION Information  7. Harvested Yield* NITROGEN MANAGEMENT Nitrogen Sources 9. Soil – Available N in Root Zone (Annualized, Ibs/ac) 10. N in Irrigation Water* (Annualized, Ibs/ac)  11. Organic Amendments*	Expected (A)  Recommended/	Actual N	
Use of ET Water app Use of mo  Productic (ibs, ton  Nitro (ic) Split Ferti Irrigation Soil Testi Tissue/Pc Fertigatio Fellian N A Cover Cre	on Units on Units s, etc.) gen Ef Check Vivater ing etiole T on Applica	n schedule to need probe (e.g. tensioneter Harvest / Yield Har	Pressure Bomb Other Other Other ARVEST / YIELD INFORMATION Information  7. Harvested Yield* NITROGEN MANAGEMENT Nitrogen Sources 9. Soil — Available N in Root Zone (Annualized, Ibrale) 10. N in Irrigation Water* (Manure/Compost/Other, Ibrale estimate)	Expected (A)  Recommended/	Actual N	
Use of ET Water app Use of mo  i. Productic (ibs, ton  8. Nitro (c) Split Ferti Irrigation Tissue/Pc Fertigatio Foliar N A Cover Crc Variable i	r in sch on Unit on Unit s, etc.) gen Ef Check Mater ing etiole T on Applica oops Rate A	n schedule to need probe (e.g. tensioneter K Harvest / Yield I Har	Pressure Bomb Other Other Other ARVEST / YIELD INFORMATION Information  7. Harvested Yield* NITROGEN MANAGEMENT Nitrogen Sources 9. Soil — Available N in Root Zone (Annualized, Ibrale) 10. N in Irrigation Water* (Manure/Compost/Other, Ibrale estimate)	Expected (A)  Recommended/	Actual N	
Water app Use of mo  S. Productic (ibs, ton  S. Nitrog  Split Ferti Irrigation  Tissue/Pc Fertigatio Foliar N A  Cover Crr Variable is	r in sch on Unit is, etc.) gen Ef Check : Water ing etiole T on Applica oops Rate A	n schedule to need probe (e.g. tensionneter Harvest / Yield Ha	Pressure Bomb Other Other Other ARVIST YIEAD INFORMATION Information 7. Harvested Yield* Nitrogen Sources 9. Soil – Available N in Root Zone (Annualized, Ibs/sic) 10. N in Irrigation Water* (Annualized, Ibs/sic) 11. Organic Amendments* (Manure/Composi/Other, Ibs/sic estimate) 12. Dry/Liquid Fertilizer N* (Ibs/sic)	Expected (A)  Recommended/	Actual N	

### GROUNDWATER PROTECTION TARGETS (GWPT)

- The GWPTs draft was approved by RB in June 2023 with some revisions to be made.
- The main purpose of the GWPTs is to incorporate them into Groundwater Quality Management Plans (GQMPs), which the Coalition must update and include the revised GWPT by June 2024
- GWPTs are non-regulatory in nature but intended to ensure the protection of groundwater/drinking water.
- Proposed GWPTs build upon previous efforts from the Coalitions to quantify current township-scale nitrogen loading at the root zone based on growerreported Irrigation and Nitrogen Management Plan Summary Report data.

# INMP SR — IRRIGATION AND NITROGEN MANAGEMENT PLAN SUMMARY REPORT

 Your data is part of the overall A-R for nitrogen applied minus nitrogen removed for townships and is how we ultimately get to the Groundwater Protection Targets-GWPTs (INMP SR data from 2017-2020 were used)

So...

- Be accurate in your reporting.
  - Update due again in June 2028

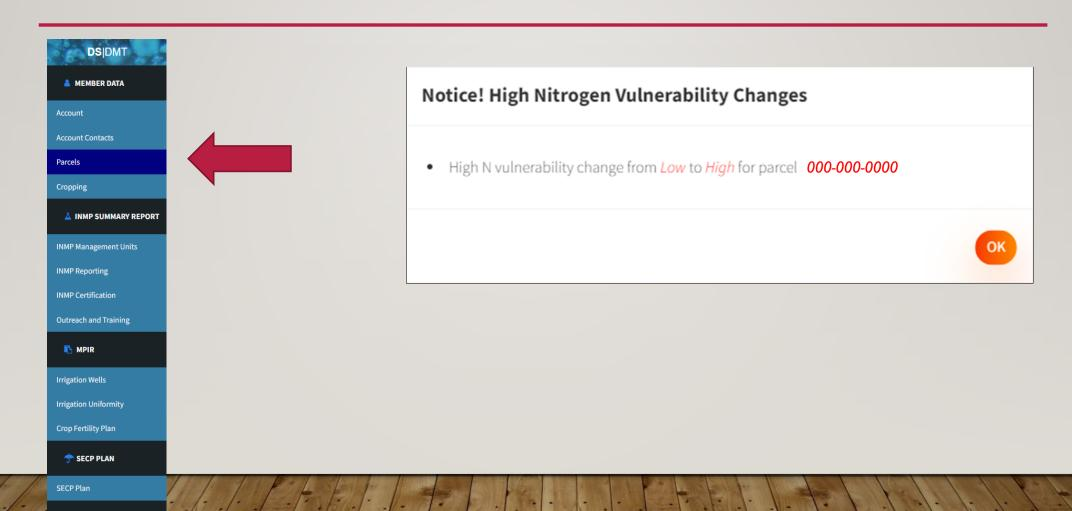
IRRIGATION AND NITROG						
ember ID: _		INMP FIEID OF MU:		lotal	Acres:	
			IRRIGATION MANAGEMENT			
		gation Method*		n Planning		
(check one for Primary; if applicable, check one for Secondary)  Primary Secondary		Secondary)	2. Crop Evapetranspiration			
		ry'	(ET, inches)			
□ □ Drip		Drip		-		
		Micro Sprinkler	3. Anticipated Crop Irrigation			
	□ □ Furrow		(inches)			
		Sprinkler				
	0	Border Strip Flood	<ol> <li>Irrigation Water N Concentration (ppm or mpl., as NO<sub>2</sub>-N)</li> </ol>			
ш	ш	riood	game inge, as noting			
		5. Irrigation I	Efficiency Practices* (Check all that	apply)		
Use of m		n schedule to need probe (e.g. tensiometer)	☐ Other			
Use of m		probe (e.g. tensiometer)	OtherARVEST / YIELD INFORMATION	Expected (A)	Actual (B)	
5. Producti	noisture	probe (e.g. tensiometer)  Harvest / Yield	OtherARVEST / YIELD INFORMATION		Actual (B)	
5. Producti (lbs, to	ion Uni	probe (e.g. tensiometer) H Harvest / Yield	Other_ ARVEST / YIELD INFORMATION	Expected (A)		
5. Producti (lbs, to	ion Uni	probe (e.g. tensiometer)  Harvest / Yield	Other  ARVEST / YIELD INFORMATION  Information  7. Harvested Yield*		Actual (B)  Actual N (B)	
6. Producti (lbs. to 8. Nitro	ion Uni ns, etc. ogen Et	probe (e.g. tensiometer,  Harvest / Yield	ARVEST / YIELD INFORMATION Information  7. Harvested Yield* NITROGEN MANAGEMENT	Expected (A)  Recommended/	Actual N	
5. Producti (lbs, to 8. Nitro	ion Uni ion Uni ions, etc.; ogen Et (Check rtilizer A	probe (e.g. tensiometer,  Harvest / Yield  t )  fficiency Practices* all that apply)	ARVEST / YIELD INFORMATION Information  7. Harvested Yield* NITROGEN MANAGEMENT Nitrogen Sources  9. Soil – Available N in Root Zone	Expected (A)  Recommended/	Actual N	
5. Producti (lbs, to 8. Nitro Split Fer	ion Uni ions, etc., ogen Et (Check rtilizer A n Water ting	probe (e.g. tensiometer,  Harvest / Yield    (ficiency Practices* all that apply)  pplications  N Testing	TO Other  ARVEST / YIELD INFORMATION Information  7. Harvested Yield*  NITROGEN MANAGEMENT  Nitrogen Sources  9. Soil — Available N in Root Zone (Annualized, Italia)  10. N in Irrigation Water* (Annualized, Italia)  11. Organic Amendments*	Expected (A)  Recommended/	Actual N	
5. Producti (lbs, to 8. Nitro Split Fer Irrigation Soil Tes	ion Unitins, etc.,	probe (e.g. tensiometer,  Harvest / Yield    (ficiency Practices* all that apply)  pplications  N Testing	ARVEST / YIELD INFORMATION Information  7. Harvested Yield* NITROGEN MANAGEMENT NITROGEN MANAGEMENT NITROGEN MANAGEMENT ON NITROGEN MANAGEMENT ON NITROGEN MANAGEMENT (Annualized, Italiae)  10. N in Propartion Water* (Annualized, Italiae)	Expected (A)  Recommended/	Actual N	
5. Producti (lbs, to  8. Nitro  Split Fer  Irrigation  Soil Tesi	ion Unions, etc., ogen	Harvest / Yield  t t t t t t t t t t t t t t t t t t	TO Other  ARVEST / YIELD INFORMATION Information  7. Harvested Yield*  NITROGEN MANAGEMENT  Nitrogen Sources  9. Soil — Available N in Root Zone (Annualized, Italia)  10. N in Irrigation Water* (Annualized, Italia)  11. Organic Amendments*	Expected (A)  Recommended/	Actual N	
5. Producti (lbs, to 8. Nitro Split Fer Irrigation Soil Tes Tissue/F Fertigati Foliar N Cover C	ion Uni	Harvest / Yield  t t t t t t t t t t t t t t t t t t	TO Other  ARVEST / YIELD INFORMATION Information  7. Harvested Yield*  NITROGEN MANAGEMENT  Nitrogen Sources  9. Soil – Available N in Root Zone (Annualized, tinulae)  10. N in Irrigation Water* (Annualized, tinulae)  11. Organic Amendments* (Manure/Compost/Other, Ibrize estimate)	Expected (A)  Recommended/	Actual N	

### GROUNDWATER – HVA HIGH VULNERABILITY AREAS 2023

GAR-Groundwater Assessment Report 2022 (September 2022)-The GAR looks at HSA (Hydrologically Sensitive Areas) parcels that overlie with HVA parcels

- The coalition is required to periodically update HVA
- 2023-Newly enrolled parcels with overlying HVA
- 2023-Parcels near DW wells with nitrate exceedances influenced by irrigated ag UPDATES IN DMT...
- The number of parcels that changed is 537 out of 1457 enrolled in the coalition.
- High to low = 345 or 24%
- Low to high = 192 or 13% May need to certify your INMP Worksheet now!
  - Get INMP self-certified or hire a CCA

# DMT – DATA MANAGEMENT TOOL HVA UPDATE 2023 PARCELS PAGE



MAPS AND REPORTS

# Nitrogen Credits: Soil, water & organic amendments

Annie Burkholder, CCA Dellavalle Laboratory anne@dellavallelab.com 530-400-1346

### Credits = Supply nitrogen to crop

#### **NITROGEN MANAGEMENT**

#### **Nitrogen Sources**

9. Soil – Available N in Root Zone (Annualized, lbs/ac)

#### 10. N in Irrigation Water\*

(Annualized, Ibs/ac)

#### 11. Organic Amendments\*

(Manure/Compost/Other, lbs/ac estimate)



Credits+ Fertilizer = Total N applied

### Credit 1: Soil - Available N in Root Zone

- Testing is recommended in row crops but not in permanent crops
  - (for annual systems enter 0 or N/A)
- Includes N mineralized:
  - from recent fertilizer or irrigations
  - mineralized from crop residues and soil organic matter
- Sample must be collected after the rainy season and just before or after planting
- To calculate the amount of nitrogen in the soil multiply the ppm (mg/kg) by 3-4 depending on the soil texture.
- Many factors effect the amount of nitrogen in the soil that will be available to the crop. Less than 100% of this nitrogen present in the soil at testing will be available.

## Example: Calculating Soil N in Root Zone

### 20 mg/kg in 0-12" and 15 mg/kg in 12-24"

Remember: mg/kg =ppm

Determining N availability in soil can be tricky. Best practice is to run periodic in-season tissue analyses to insure adequate nutrition.

## Credit 2: N in Irrigation Water

#### Nitrate in your water is the same as fertilizer N

#### Converting N in irrigation water to fertilizer N:

Nitrate-N (in ppm or mg/L) x (feet  $H_2O$  transpired) x (2.7) = **pounds N taken** up by crop

#### Example:

Lab reports 10 mg/L Nitrate-N and the crop's ET is 3 feet

10 mg/L x 3 acre feet x 2.7 = **81 pounds of nitrogen** (Some of this nitrogen may be "applied" when it can not be effectively utilized by the crop, thus an efficiency factor of 0.7-0.9 may be used)

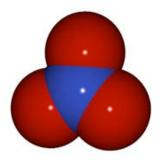
## Converting between nitrate and nitrate-N

Measuring **Nitrate**:

Measuring Nitrate-N:

 $45 \text{ ppm NO}_3 \text{ (measure } 1 \text{ N} + 3 \text{ O})$ 

10 ppm  $NO_3$ -N/ (measure 1 N only)







**Preferred Measurement** 

To convert nitrate to nitrate-nitrogen: Nitrate Nitrogen = Nitrate x 0.226

## Potential savings when accounting for N in irrigation water

NO3-N	Pounds nitrogen	T	omato			Walnut			Almond		
ppm or mg/L	acre-feet	ET is approximately 2 feet		ET is approximately 3 feet			ET is approximately 3.5 feet				
		(a)	(b)	(c)	(a)	(b)	(c)	(a)	(b)	(6	c)
10	27	54	40.5	\$ 27	81	60.75	\$ 41	94.5	70.875	\$	48
15	40.5	81	60.75	\$ 41	121.5	91.125	\$ 61	141.75	106.313	\$	71
20	54	108	81	\$ 54	162	121.5	\$ 82	189	141.75	\$	95

- (a) Pounds of nitrogen taken up by the crop.
- (b) Due to nitrogen uptake timing, not all nitrogen in the water will be "useful" to the crop. This example assumes that 75% of the applied N in irrigation water is effective.
- (c) Potential saving per acre.

### Credit 3: N Organic Amendments

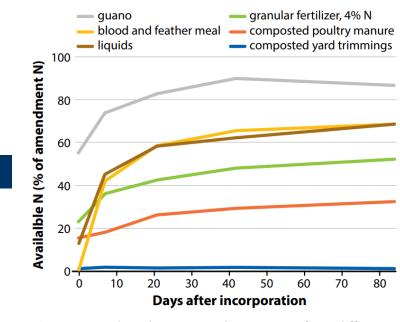
Organic matter applied to the soil in-season, such as manure, compost, or cover crop residue will release N over time (mineralization)

- N released is dependent on soil temperature, moisture, C:N ratio of the amendment (lower C:N ratio will release more quickly), incorporation
- Calculations depend on whether is a one-time application or an annual application

### Organic Nitrogen Mineralized in the Soil

### Single application of organic matter

- N credits = dry lbs. OM x % N x % decomposition 1st year
- Laboratory analysis is needed to determine %N in the material



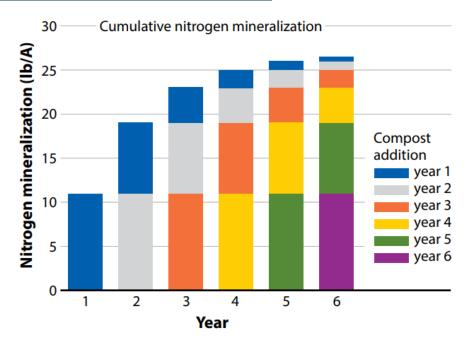
**Figure 8.** Predicted nitrogen release curves from different amendment types under warm, moist conditions (Lazicki et al. 2020).

#### **First Year Decomposition Rates**

Cured Compost	5-10%
Dried Manure	20-30%
Cover Crop	10-35%
Lagoon Water	40-50%

### Organic Nitrogen Mineralized in the Soil

- Consistent application OM or a growing of cover crop yearly
  - N Contribution = Dry lbs. OM x % N x 70%



**Figure 2.** A model of available mineral nitrogen increasing and approaching a steady state after about 4 years, when receiving continual application of the same amount of organic nitrogen (43 lb N/acre) from a cover crop (Crohn 2004).

### Whole Orchard Recycling

Proper nitrogen applications are important the first leaf after whole orchard recycling:

- 1/4 oz at planting
- 5 oz actual N per tree (45 lbs N/acre) during first leaf and apply early
- Apply N in small frequent doses, applying no more than one ounce per application or you can burn trees.
- Only a difference the first year, 2<sup>nd</sup> and 3<sup>rd</sup> leaf should receive standard nitrogen rate.

### Resources on organic amendment N mineralization

Estimating Nitrogen Availability in Organic Annual Production https://anrcatalog.ucanr.edu/Details.aspx?itemNo=8712

Article: https://ucanr.edu/sites/SFA/files/322312.pdf

Worksheet: https://ucanr.edu/sites/SFA/files/322313.pdf

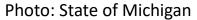
Calculator: http://geisseler.ucdavis.edu/Amendment\_Calculator.html

# Nitrogen Credits: Soil, water & organic amendments

Annie Burkholder, CCA Dellavalle Laboratory anne@dellavallelab.com 530-400-1346

# Organic soil amendments: Biosolids







Amy King Watershed Project Manager Solano RCD

### **Biosolids definition**

Biosolids are a product of the wastewater treatment process. During wastewater treatment the liquids are separated from the solids. Those solids are then treated physically and chemically to produce a semisolid, nutrient-rich product known as biosolids. The terms 'biosolids' and

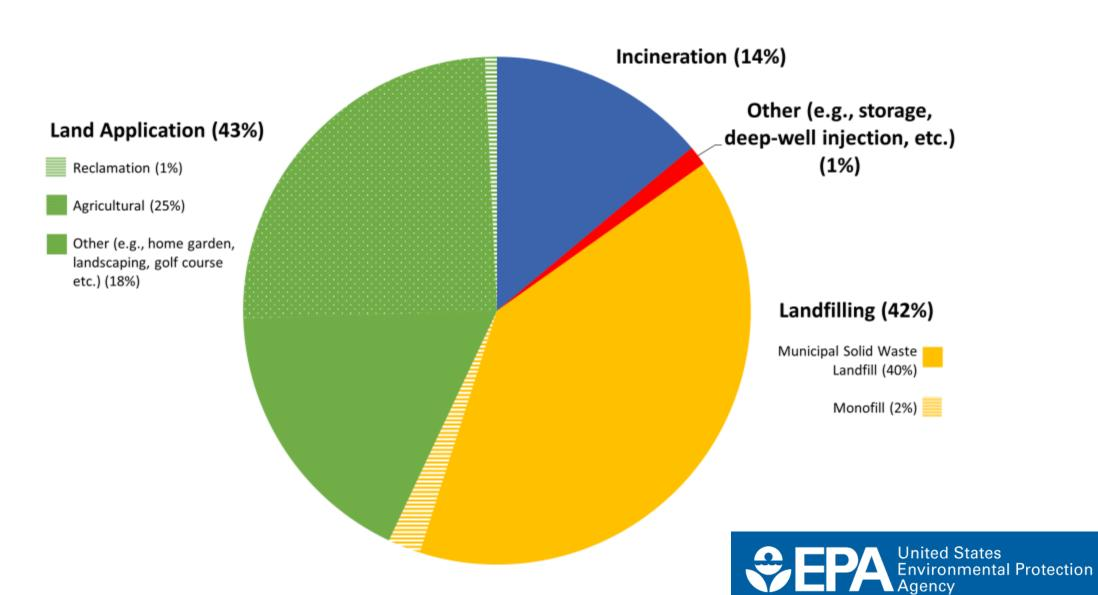
'sewage sludge' are often used interchangeably.







# Biosolids Use & Disposal from 2021 Biosolids Annual Program Reports



### **Biosolids sources**



Facility at the Fairfield-Suisun Sewer District converts 100% of the solid waste to usable product (Class A fertilizer)



### **Biosolids sources**





Facilities in Sacramento County

– sell both pelletized and wet

product

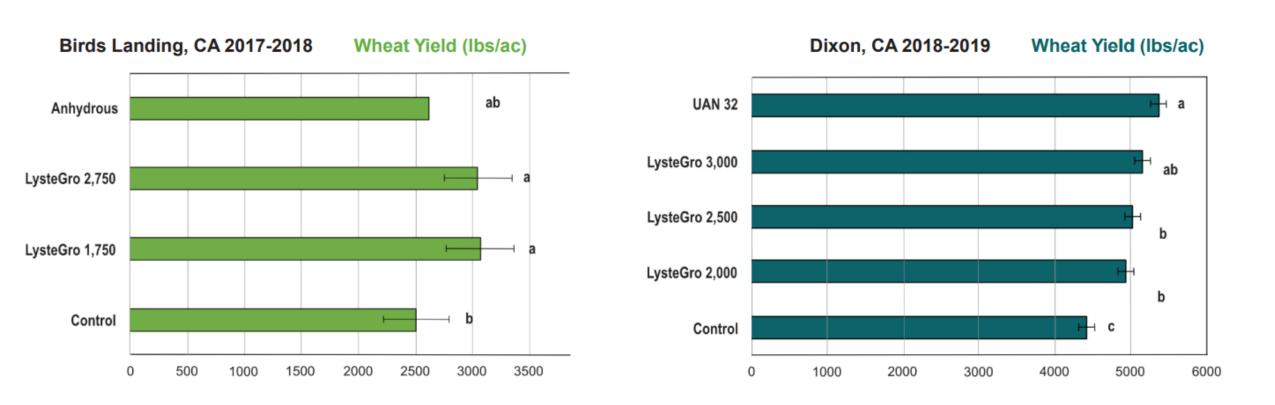
# What biosolids bring to your soil system

- Biosolids are not compost! They are an organic fertilizer with a C:N ratio around 1.
- The N is tied to carbon in organic molecules upon application. Microbes break these down and release N as ammonia and nitrate.
- Biosolids contain numerous micronutrients in addition to N-P-K
- As an organic input, multi-year applications will build organic matter in the soil.
- Metered N release means less opportunity for N loss to groundwater or atmosphere.



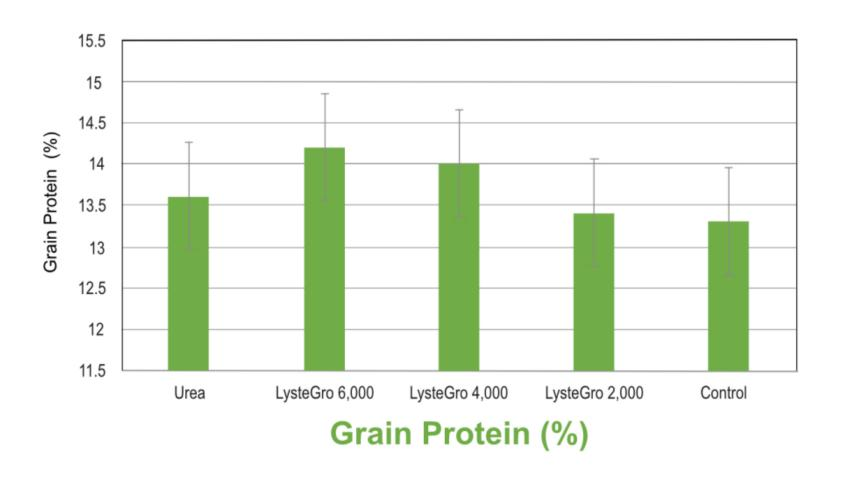
# What biosolids bring to your soil system

Using Lystek's LysteGro product as an example:



LysteGro performed similarly to traditional inorganic fertilizers

# What biosolids bring to your soil system



LysteGro fields had significantly higher grain N at harvest, possibly due to late season N mobilization in the biosolids

# How to account for this source of N in your reporting

·	NITROGEN MANAGEMENT		
8. Nitrogen Efficiency Practices* (Check all that apply)	Nitrogen Sources	Recommended/ Planned N (A)	Actual N (B)
Split Fertilizer Applications	9. Soil – Available N in Root Zone (Annualized, Ibs/ac)		
☐ Irrigation Water N Testing ☐ Soil Testing	10. N in Irrigation Water* (Annualized, lbs/ac)		
☐ Tissue/Petiole Testing ☐ Fertigation	11. Organic Amendments* (Manure/Compost/Other, lbs/ac estimate)		
☐ Foliar N Application ☐ Cover Crops	12. Dry/Liquid Fertilizer N* (lbs/ac)		
☐ Variable Rate Applications using GPS  Other: Biosolids fertilizer	13. Foliar Fertilizer N* (lbs/ac)		
Other:	14. TOTAL NITROGEN (lbs/ac)		

# How to account for this source of N in your reporting

Using Lystek's LysteGro product as an example:

$$N-P-K = 4.5 - 7 - 2.5$$

The product weighs about 8.76 lbs/gal Applied at 3,000 lbs/ac = 1.314 dry tons/ac At 4.5% N, this = 130 lbs N/ac



	NITROGEN MANAGEMENT		
8. Nitrogen Efficiency Practices* (Check all that apply)	Nitrogen Sources	Recommended/ Planned N (A)	Actual N (B)
Split Fertilizer Applications	9. Soil – Available N in Root Zone (Annualized, Ibs/ac)		
☐ Irrigation Water N Testing ☐ Soil Testing	10. N in Irrigation Water* (Annualized, Ibs/ac)	10	8
☐ Tissue/Petiole Testing ☐ Fertigation	11. Organic Amendments* (Manure/Compost/Other, lbs/ac estimate)	150	130
☐ Foliar N Application ☐ Cover Crops	12. Dry/Liquid Fertilizer N* (lbs/ac)		
☐ Variable Rate Applications using GPS  Mother: Biosolids fertilizer	13. Foliar Fertilizer N* (lbs/ac)		
Other:	14. TOTAL NITROGEN (lbs/ac)	160	138

# Questions or suggestions welcomed!

Amy King
Solano Resource Conservation District
Watershed Project Manager
530-848-3551
Amy.King@solanorcd.org

1170 N. Lincoln Street, Suite 110 Dixon, CA 95620 707-678-1655 x101





### THANK YOU FOR ATTENDING!

- In-person attendees- CEU certificates will be emailed or mailed to all participants who signed in.
- Zoom attendees- CEU certificates will be emailed to all participants who signed into the chat room and had their cameras on.
- If you do not receive the certificate by the end of next week, contact Martha at 707-678-1655 x103 or marthamckeen@dixonrcd.org



Any questions or comments?